




City Council Study Session April 10, 2018



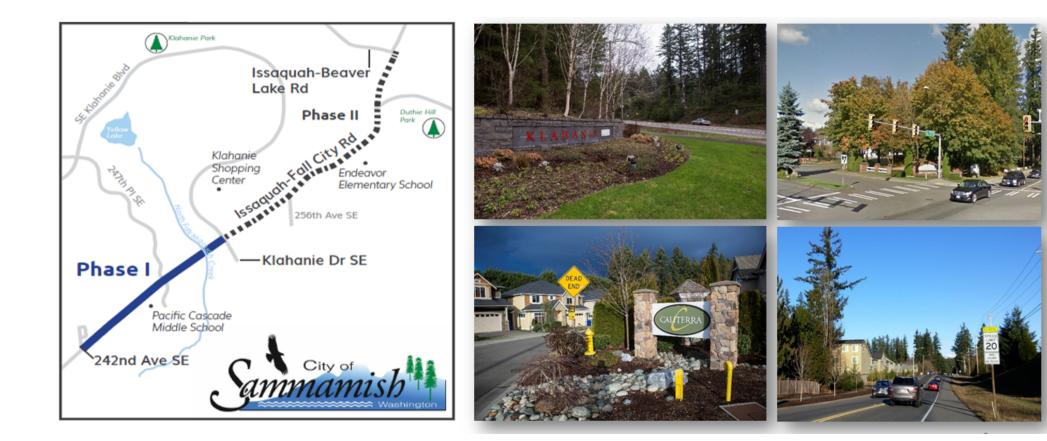


- Overview, Timeline, Budget
- Traffic Maps and Findings
- Questions
- Direction from Council

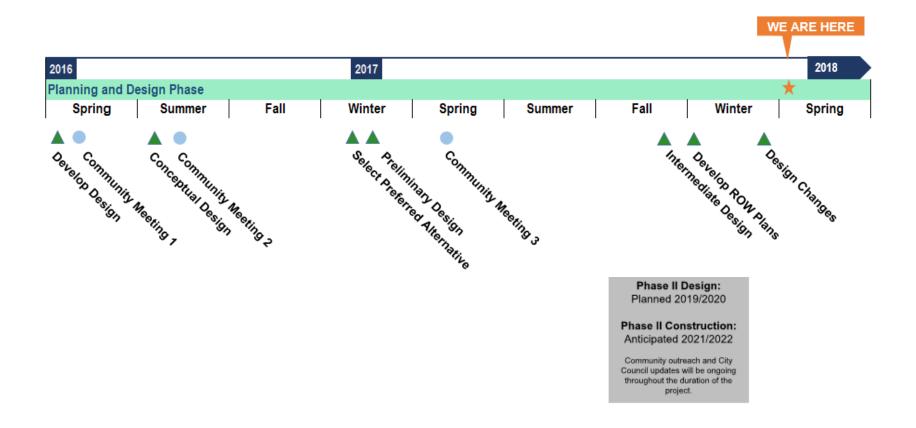




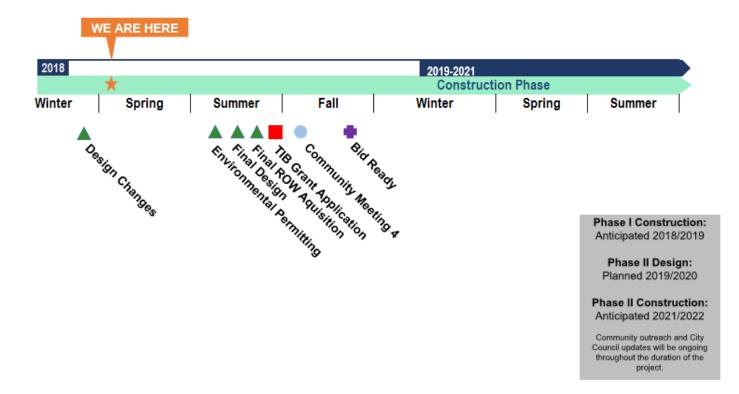
## Project Overview – Congestion Relief & Safety











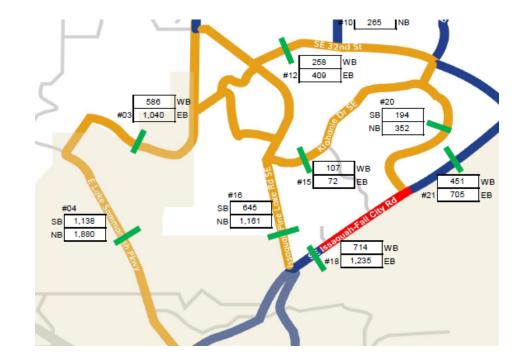


# Preliminary Estimates of Probable Construction \$

#### **Estimates include Construction Activities only**

Conceptual Design Estimate (Nov., 2014)	\$16.2 Million
Planning Level Estimate (Feb., 2017)	\$20.3 Million
Preliminary Design Estimate (June, 2017)	\$23.1 Million
Intermediate Design Estimate	\$27.8 Million
Intermediate Design Estimate Current Plan – Stay the Course	\$27.8 Million \$26.2 Million

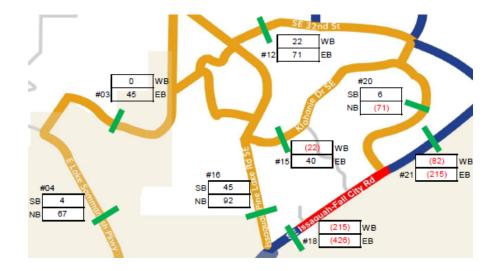


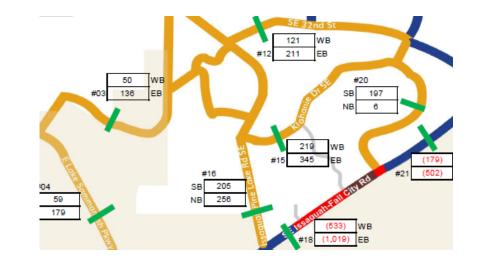


Existing (2016 counts)



### Traffic Maps PM Peak DIFFERENCE BETWEEN 2016 PM PEAK AND CONSTRUCTION VOLUMES





#### WITH IFCR OPEN FOR BRIDGE CONSTRUCTION

WITH IFCR CLOSED FOR BRIDGE CONSTRUCTION



### **Looking For Council Direction on:**

- Stay the Course with Roadway Design Modifications, or
- Resolution to Close the Roadway for Bridge Construction



