# SE ISSAQUAH-FALL CITY ROAD IMPROVEMENT PROJECT



# COUNCIL BRIEFING 1 APRIL 19, 2016

#### ► PROJECT PURPOSE

- ► Improve SE Issaquah-Fall City Road to the city's principal arterial standard between 247<sup>th</sup> PL SE and Klahanie Drive SE
- ► Two (2) travel lanes in each direction, with curbs, gutters, sidewalks, landscape, amenity/landscape strips and bike lanes.

# COUNCIL BRIEFING 1 APRIL 19, 2016

- ► PROJECT HISTORY ISSAQUAH-FALL CITY RD
  - ▶ 1883: King County first established road
  - ▶ 1926: Appears on a Metsker map in its present day alignment, graded, graveled but still unpaved
  - ► February 10, 1995: Draft **Environmental Impact** Statement (E.I.S.) was issued by King County
  - ▶ March 6, 1996: Final E.I.S. was completed by King County selecting 5-lane alternative with ~20-feet of fill at stream



# DRAFT COMMUNICATIONS PLAN

- Outreach goals and strategy:
- Fulfill City's commitment to improve safety, mobility and access along the Issaquah-Fall City Road corridor.
- 2. Provide city leadership, key stakeholders, community organizations, affected businesses/residents, and broader traveling public with information and input opportunities
- 3. Listen to community concerns and priorities in final project design

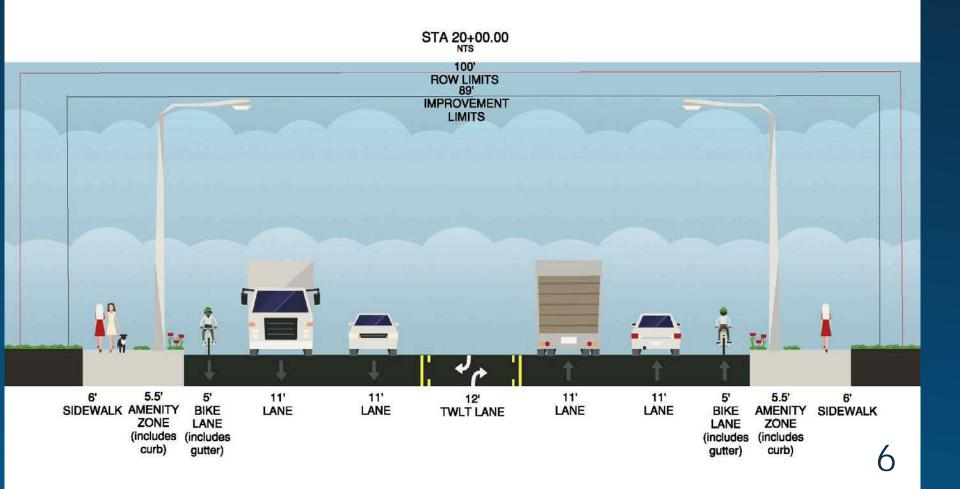


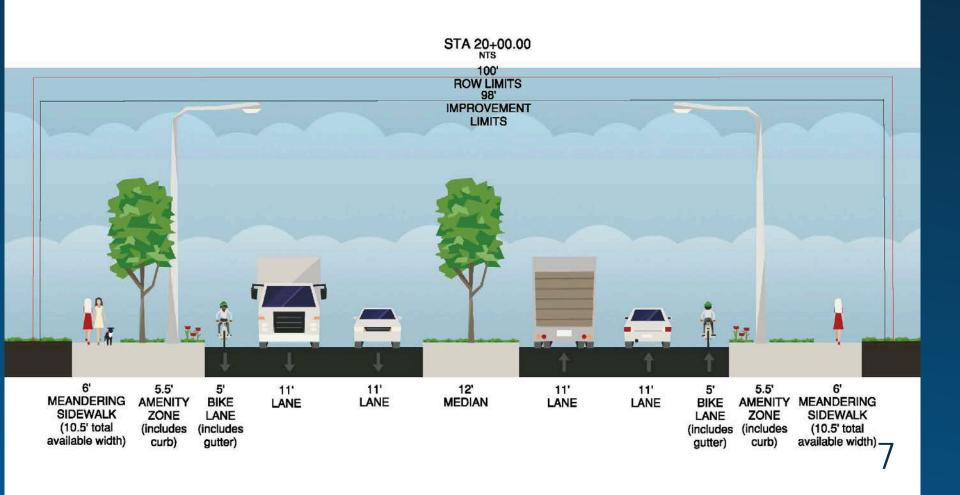
# PROJECT CROSS SECTIONS, STA 20+00

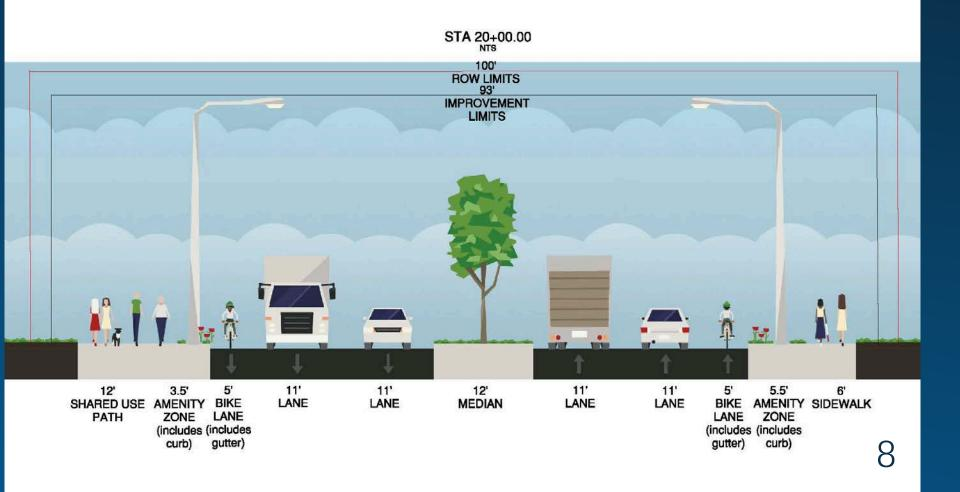
#### CROSS SECTION STATION LOCATIONS

NTS

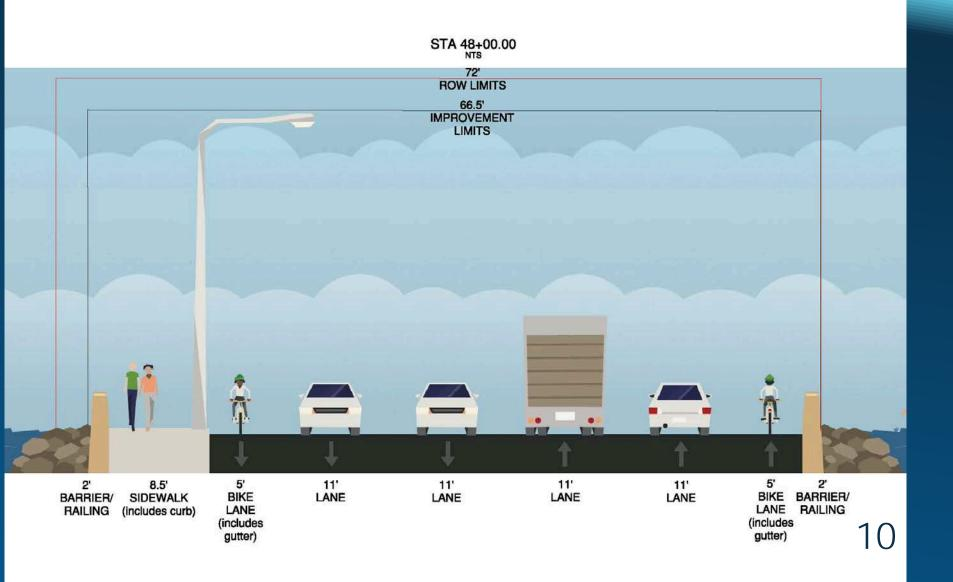


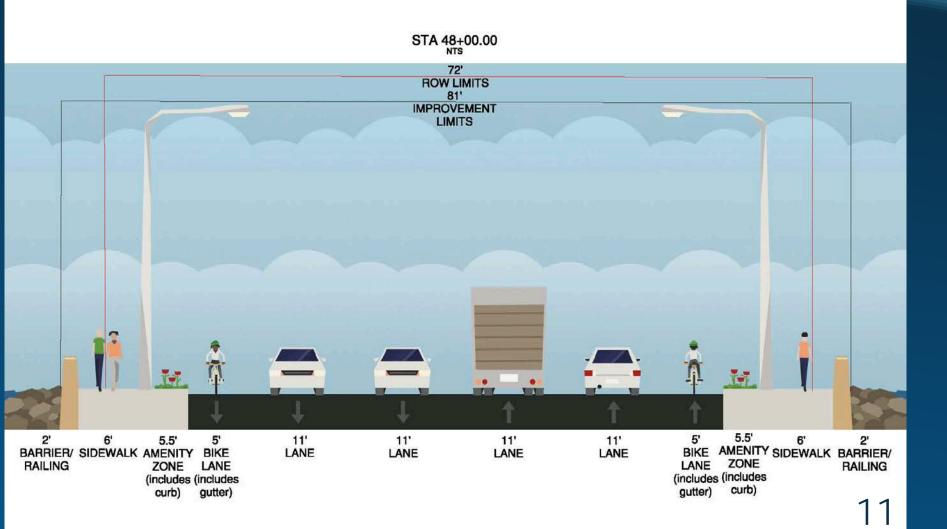


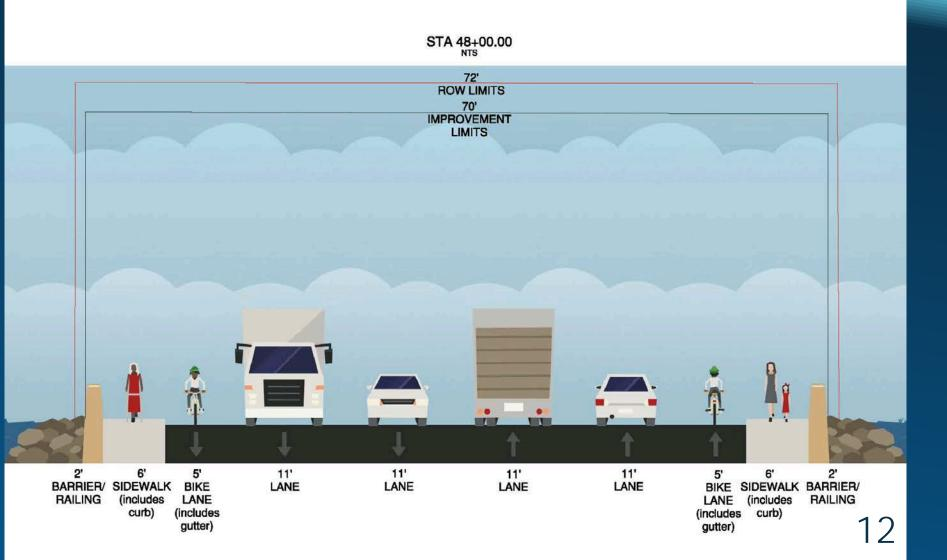






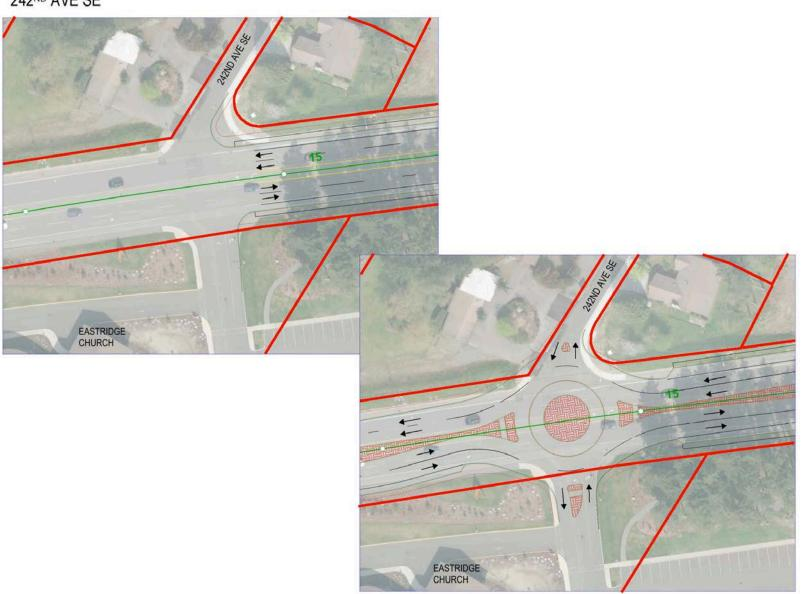






## 242<sup>ND</sup> AVE SE: 5 LANE & ROUNDABOUT OPTIONS

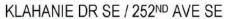
242ND AVE SE

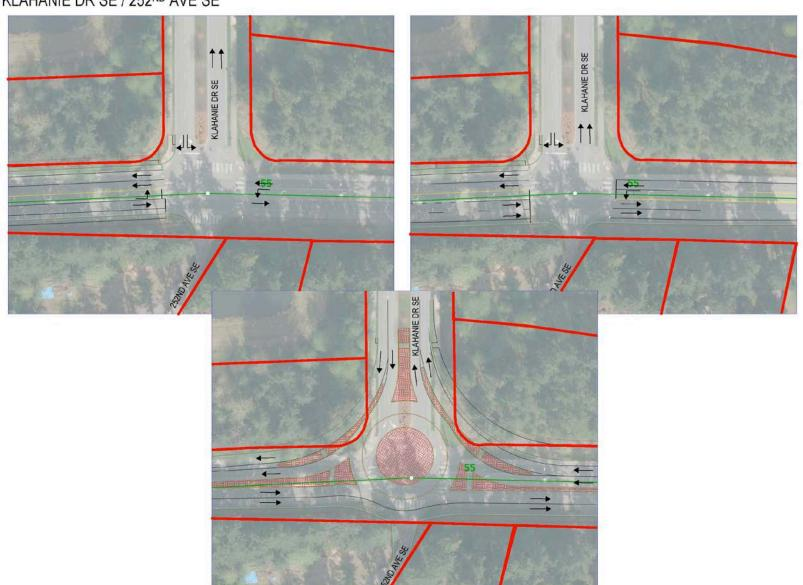


## 247<sup>TH</sup> PL SE: 5 LANE & ROUNDABOUT OPTIONS

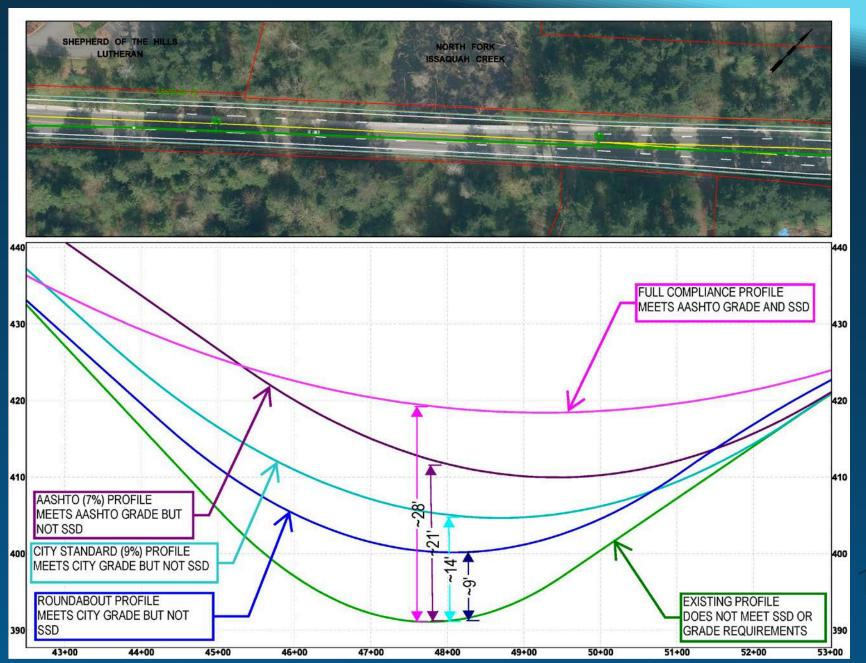


## KLAHANIE DR SE: 5 LANE & ROUNDABOUT OPTIONS





#### PROFILE AT STREAM



#### Steel Arch Culvert

## STREAM CROSSING OPTION 1





#### Precast Cement Box Culvert

## STREAM CROSSING OPTION 2







#### Bridge

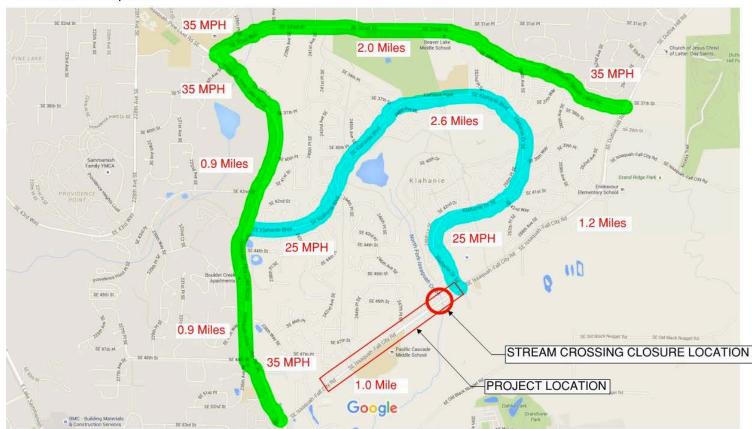
## STREAM CROSSING OPTION 3







#### **Detour Route Options**



#### Comparison

	Construction Duration	Low Cost	High Cost	Note
Steel Arch Culvert	Weekend	\$450/ LF	\$550/LF	Options for an inverted bottom when soils are poor and spread footing foundation when soils are good
Concrete Box Culvert	Weekend	\$1,400/ LF	\$1,600/LF	Relatively low maintenance
Bridge	4-6 Weeks	\$8,750/LF	\$11,250/LF	Allows for the greatest stream capacity and flow

# PROJECT SCHEDULE

▶ Design: March 2016 to March 2017

► April 19 Council Briefing 1

May 12 Public Meeting 1, Pacific Cascade MS, 6-8pm

► May 17 Council Briefing 2

► May 24 Selection of Preferred Alternative

▶ June 8 Public Meeting 2, Pacific Cascade MS, 6-8 pm

► August 29 30% Design Completion

► Sept 13 Council Briefing 3

► Oct 5 Public Meeting 3

► Nov 28 60% Design Completion

► Dec 13 Council Briefing 4

► Feb 21, 2017 90 % Design Completion